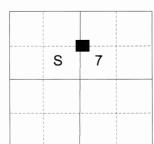
CERTIFIED RECORD OF LAND CORNER MONUMENTATION

HISTORY OF ORIGINAL CORNER ESTABLISHED:

Corner not established.

T2N R39EF-03



DESCRIPTION OF CORNER EVIDENCE FOUND: None.

See Survey Number 032-2019 DESCRIPTION OF MONUMENT AND ACCESSORIES I ESTABLISHED TO MONUMENT THE ORIGINAL LOCATION OF THIS CORNER:

At position by Survey I set a $5/8" \times 30"$ iron pin, 27" in the ground, with 2 $\frac{1}{2}"$ aluminum cap marked as shown below, from which:


NEW BEARING OBJECTS:

An 8" Western Larch bears South 19° East a dist. of 5.95 ft., marked CN 1/16 S7 BT. A 5" Western Larch bears South 76° West a dist. of 7.20 ft., marked CN 1/16 S7 BT.


Set steel fence post approx. 1 ft. East


Falls approx. 5 ft. West of North/South running forest road.

I hereby certify that the corner was monumented on October 2, 2019. Witness: Kyle A. Tucker









I used a steel tape and magnetic compass in the establishment of the new accessories. I used 13° East declination, the distances are to a 60d spike driven into the right side of the root crown of the bearing trees. A brass washer marked OPLS 83571 is attached to the BT blaze of the new bearing trees.