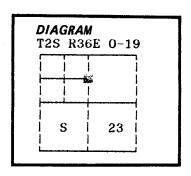
CERTIFIED RECORD OF LAND CORNER MONUMENTATION

History of original corner establishment: Corner not previously established.




No record of subsequent monumentation found in Union County survey records.

Description of corner evidence found:

Corner not previously established.

See map of survey dated June, 1989.



Description of monument and accessories I established to perpetuate the

original location of this corner: At position determined by survey, I set a $2\frac{1}{2}$ " x 30" aluminum pipe with aluminum cap marked as shown, 28 inches in the ground, from which:

New BTs:

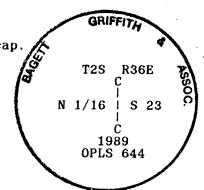
A 13 inch diameter Ponderosa Pine bears N64°E, 19.48 feet marked CN 1/16 S23 BT A 14 inch diameter Douglas Fir bears S36°E, 6.70 feet marked CN 1/16 S23 BT

Painted a 6 inch red band around all BTs and attached bearing tree and land survey monument signs.

Set a steel fencepost approximately 5 feet South with land survey monument and property boundary signs attached.

Raised a mound of stone around monument, 3 ft. base to top of cap.

I hereby certify that the above corner point was perpetuated as hereon described on June 4, 1989.



OREGON
JULY 10, 1964

DUANE I. GRIFFITH

REGISTERED PROFESSIONAL AND SURVEYOR

I used a steel tape and magnetic compass in the establishment of new accessories. I used 17° East magnetic declination and the distances are to a 50d spike driven in the right side of the root crown. I attached a brass washer marked OPLS 644 to the BT blaze.

Office of	County of
State of, I hereby certify that the within instrument was filed in this office	
for record on the day of	
by	
(COUNTY OFFICIAL)	(DEPUTY)

Form R6-7100-57 (9/71)