#### HISTORY OF ORIGINAL CORNER ESTABLISHED:

Corner originally established by William Odell under GLO joint contract number 120 dated May 27, 1867. Surveyor General field notes state:

Set post for 1/4 sec. from which:

A Pine 15 ins. diam bears N 78° W 8.5 lks dist. A Pine 16 ins. diam bears S 85° W 6.20 lks dist.

Corner was found and tied in Oregon State Highway Dept. strip map 5B-29-3.

Union County Surveys 82-72 and 84-72 used the tied position from the O.S.H.D. strip map.

Corner monumented by Gregory Blackman in 2006. Union County Survey 014-2006 states:

The North 1/4 corner of Section 1 was originally found by Oregon State Highway crews and tied by Surveys 82-72 and 84-72 but no monument was set. A 2 ½" "Union County Surveyor" aluminum pipe with cap was set at the record position as tied by said Surveys.

#### DESCRIPTION OF CORNER EVIDENCE FOUND:

Found a 2 1/2" aluminum pipe, 3" above ground with 21/2" aluminum cap marked as shown.

6" x 6" wood fence corner bears North West approx. 1" with fences running North and West.

## DESCRIPTION OF MONUMENT AND ACCESSORIES I ESTABLISHED TO PERPETUATE THE ORIGINAL LOCATION OF THIS CORNER:


From the aluminum pipe monument:

#### NEW BEARING OBJECTS:


A 5/8" x 30" iron pin with 2" aluminum cap bears North 85°49' West, a dist. of 12.88 ft., marked NW RP. A 5/8" x 30" iron pin with 2" aluminum cap bears South 22°50' West, a dist. of 10.85 ft., marked SW RP. A 5/8" x 30" iron pin with 2" aluminum cap bears South 41°39' East, a dist. of 25.02 ft., marked SE RP. A 5/8" x 30" iron pin with 2" aluminum cap bears North 10°30' East, a dist. of 9.08 ft., marked NE RP.

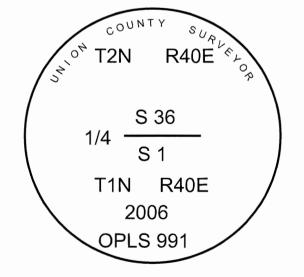
Corner lies North of Highway 82 and West of a pond.

I hereby certify that the corner was perpetuated on January 22, 2019. Witness: Kyle A. Tucker



Renewal Date: June 30, 2019





I used a Leica 14 RTK GPS in the establishment of the new accessories. Basis of Bearing is as per Survey 014-2006, the distances are to the center of the aluminum caps of the bearing objects.

T 1 N R 40 E A-23

A-23


# HORIZONTAL CONTROL DATA UNION COUNTY, OREGON OREGON STATE PLANE, NORTH ZONE (3601)

STA NAME: 2019002

## 1/4 SECTION CORNER COMMON TO SECTIONS 1 AND 36

TWP. 1 &2N RGE. 40 E.	GEODETIC COORD: NAD 83(91)	
DATE TIED: January 23, 2019	LAT: 45 ° 36 ' 5.25083 " N	
SURVEYOR: RICK G. ROBINSON OPLS 2219	LONG: 117 ° 45 ' 25.91022 " W	
FIRM: BAGETT, GRIFFITH, & BLACKMAN 2006 ADAMS AVENUE	SP. COOR: NAD 83(91)	
LAGRANDE, OR 97850 (541) 963-6092	N: 717294.902 INT FT	•
	E: 8903967.307 INT FT	
TYPE: GPS	THETA: 1 ° 56 ' 42.5664045 "	
ORDER: SECOND CLASS: 1	SCALE FACTOR: 0.9999230793	
	ELEV: 3561.58 US FT.	

### ELEV: DATUM: NGVD 29



1 METER = 3.2808333333... US FEET = 39.37 INCHES 1 METER = 3.280839895 INT'L FEET OR 1 INCH = 2.54 CM TO CALCULATE ELEVATION FACTOR ( IN THE NORTH AMERICAN CONTINENT) DIVIDE 20,906,000 BY (20,906,000 + ELLIPSOID ELEV. IN FEET)