CERTIFIED RECORD OF LAND CORNER MONUMENTATION

HISTORY OF ORIGINAL CORNER ESTABLISHMENT: None

Survey 95-74 indicates position for this corner.

No record of subsequent monumentation found in UNION COUNTY survey records.

DESCRIPTION OF CORNER EVIDENCE FOUND: None

See Survey Number 024-1997.


DESCRIPTION OF MONUMENT AND ACCESSORIES I ESTABLISHED TO PERPETUATE THE ORIGINAL LOCATION OF THIS CORNER: At position determined by survey, I set a 2 1/2" x 30" aluminum pipe with 2 1/2" aluminum cap marked as shown below, 28" in the ground, with ring of stone. BEARING TREES: A 20" Ponderosa Pine bears N75°W, 35.5 feet, marked NE1/16 S25 BT.

A 14" Ponderosa Pine bears N12°E, 80.7 feet, marked X BT.

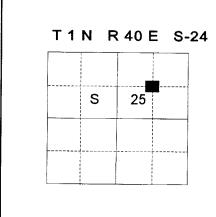
I hereby certify that the corner was monumented on August 1, 1997. Witnesses: Jeff Madsen and Greg Blackman Jr.


REGISTERED
PROFESSIONAL
LAND SURVEYOR
Afferry P. Peterse

JEFFERY P. PETERSEN 2625 Renewal Bate: December 31, 1998



I used a steel tape and magnetic compass in the establishment of the new accessories. I used 18° East declination, the distances are to a 50d spike driven in the right side of the root crown. I attached a brass washer marked OPLS 2625 to the bearing tree blaze.





S-24