## **UNION COUNTY SURVEYOR**

## **CERTIFIED RECORD OF LAND CORNER MONUMENTATION**

HISTORY OF ORIGINAL CORNER ESTABLISHMENT:

None

DESCRIPTION OF CORNER EVIDENCE FOUND:

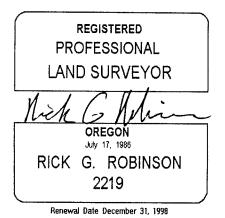
NONE


See Union County Survey 033-1998


DESCRIPTION OF MONUMENT AND ACCESSORIES I ESTABLISHED TO PERPETUATE THE ORIGINAL LOCATION OF THIS CORNER: At position determined by survey, I set a 2½" x 30" aluminum pipe with aluminum cap marked as shown below, 27" in the ground from which:

A 15 inch Douglas Fir bears N27°E, a distance of 56.60 feet, marked CN 1/16 BT. A 15 inch Douglas Fir bears N34°W, a distance of 38.40 feet, marked CN 1/16 BT.

I hereby certify that the corner was monumented on August 28, 1998. Witness: Jeff Madsen, Norbert Volny, Greg Blackman Jr.







I used a steel tape and magnetic compass in the establishment of the new accessories. I used 18° East declination, the distances are to a 60d spike driven into the root crown of the bearing tree. A brass washer marked OPLS 2219 is attached to the BT blaze.

B-11

T1S R40E B-11

