## UNION COUNTY SURVEYOR


#### **CERTIFIED RECORD OF LAND CORNER MONUMENTATION**


HISTORY OF ORIGINAL CORNER ESTABLISHMENT: Corner originally established by Henry Meldrum under GLO contract Number 450, dated December 1, T1S R40E N-07 Surveyor General record states: 1882. Set post for 1/4 sec cor from which: A Pine 48" dia. bears N48°W, 37 lks. S 17 A Fir 24" dia. bears S12°E, 55 lks. No record of subsequent monumentation found in Union County survey records. DESCRIPTION OF CORNER EVIDENCE FOUND: NONE Corner position falls in the North edge of an existing logging road. See Union County Survey 045-1998 DESCRIPTION OF MONUMENT AND ACCESSORIES I ESTABLISHED TO PERPETUATE THE ORIGINAL LOCATION OF THIS CORNER: At position determined by survey, I set a 21/2" x 30" aluminum pipe with aluminum cap marked as shown below, 32" in the ground (2" below the surface of the roadway) from which:

A 12 inch White Fir bears N44°E, a distance of 43.80 feet, marked 1/4 S17 BT. A 20 inch Tamarack bears S56°E, a distance of 101.92 feet, marked 1/4 S20 BT. A 13 inch Ponderosa Pine bears S71°W, a distance of 72.33 feet, marked 1/4 S20 BT. A 12 inch Ponderosa Pine bears N8°W, a distance of 37.52 feet, marked 1/4 S17 BT.

I hereby certify that the corner was monumented on October 21, 1998. Witness: Norbert Volny, Rick Robinson







I used a steel tape and magnetic compass in the establishment of the new accessories. I used 18° East declination, the distances are to a 60d spike driven into the root crown of the bearing tree. A brass washer marked OPLS 2219 is attached to the BT blaze.

## HISTORY OF ORIGINAL CORNER ESTABLISHED:

Corner originally established by Henry Meldrum under GLO contract number 450 dated June 11th, 1882. Surveyor General field notes state: Set post for 1/4 sec. cor., from which: A Pine 48 ins. diam bears N 48° W 37 lks dist. marked 1/4 S ΒT A Fir 24 ins. diam bears S 12° E 55 lks dist. marked 1/4 S BT

In 1998 Rick Robinson found no original evidence and set an aluminum pipe at proportion position as per Union County Union County Monumentation Record 090-Survey 045-1998. 1998R states: At position determined by survey, I set a 2 1/2" x 30"

aluminum pipe with aluminum cap marked as shown below, 32" in the ground (2" below the surface of the roadway)

from which:

A 12" White Fir bears North 44° East a distance of 43.80 ft., marked 1/4 S17 BT. A 20" Tamarack bears South 56° East a distance of 101.92 ft., marked 1/4 S20 BT. A 13" Ponderosa Pine bears South 71° West a dist. of 72.33 ft., marked 1/4 S20 BT. A 12" Ponderosa Pine bears North 8° West a dist. of 37.52 ft., marked 1/4 S17 BT.

## DESCRIPTION OF CORNER EVIDENCE FOUND:

A 2 1/2" x 30" aluminum pipe, 30" in the ground, mangled with no cap and bent to the West due to road excavation, from which: A 17" White Fir bears North 44° East a distance of 43.80 ft., alive and vigorous with healed blaze. A 21" Tamarack bears South 56° East a distance of 101.92 ft., alive and vigorous with scribes visible on partially healed blaze. An 18" Ponderosa Pine bears South 71° West a dist. of 72.33 ft., alive and vigorous with healed blaze. A 14" Ponderosa Pine bears North 8° West a dist. of 37.52 ft., alive and vigorous with healed blaze.


## DESCRIPTION OF MONUMENT AND ACCESSORIES I ESTABLISHED TO PERPETUATE THE ORIGINAL LOCATION OF THIS CORNER:

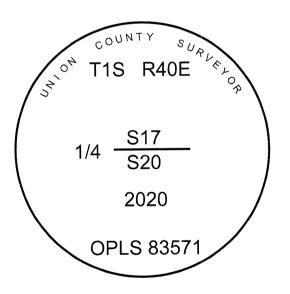
At record distance and bearing from found bearing trees I excavate the mangled pipe and set a 2 1/2" aluminum pipe with 2 1/2" aluminum cap marked as shown below, 34" in the ground (4" below the road surface),

I hereby certify that the corner was monumented on April 21, 2020. Witness: Kyle A. Tucker



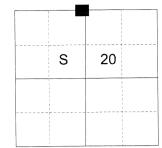
Renewal Date: June 30, 2021





I used a steel tape and magnetic compass in the establishment of the new accessories. I used 14° East declination, the distances are to a 60d spike driven into the right side of the root crown of the bearing trees. A brass washer marked OPLS 83571 is attached to the BT blaze of the new bearing trees.

## T1S R40EN-07



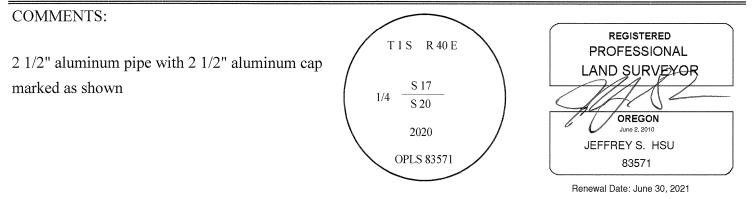
# HORIZONTAL CONTROL DATA UNION COUNTY, OREGON OREGON STATE PLANE, NORTH ZONE (3601)

STA NAME: 2020031

## 1/4 CORNER COMMON TO SECTIONS 17 AND 20

TWP. 1 S RGE. 40 E.	GEODETIC COORD: NAD 83(91)	
DATE TIED: April 21, 2020	LAT:	45 ° 28 ' 16.74591 " N
SURVEYOR: JEFFREY S. HSU OPLS 83571	LONG:	117 ° 50 ' 23.12275 " W
FIRM: BAGETT, GRIFFITH, & BLACKMAN 2006 ADAMS AVENUE	SP. COOR: NAD 8	3(91)
LAGRANDE, OR 97850 (541) 963-6092	N: 669163.8	65 INT FT.
· · ·	E: 8884410.	813 INT FT.
TYPE: GPS	THETA:	1 ° 53 ' 11.8 "
ORDER: SECOND CLASS: 1	SCALE FACTOR:	0.9999085055
	ELEV: 3903.78	US FT.

### ELEV: DATUM: NGVD 29



1 METER = 3.2808333333... US FEET = 39.37 INCHES 1 METER = 3.280839895 INT'L FEET OR 1 INCH = 2.54 CM TO CALCULATE ELEVATION FACTOR ( IN THE NORTH AMERICAN CONTINENT) DIVIDE 20,906,000 BY (20,906,000 + ELLIPSOID ELEV. IN FEET)