CERTIFIED RECORD OF LAND CORNER MONUMENTATION

HISTORY OF ORIGINAL CORNER ESTABLISHMENT:

Corner established by Henry Meldrum under GLO Contract number 450, dated June 11, 1882. Surveyor General record states: Set a post 3 ft. long for 14 corner, marked 4 sec. cor, From Which:

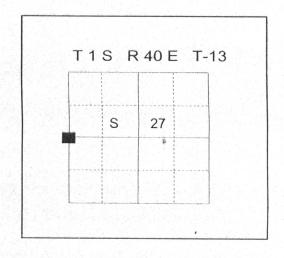
A fir 12 inches in diameter bears N43°E, 41 lks. Marked 4 S BT.

A fir 12 inches in diameter bears S28°W, 15 lks, marked 4 S BT.

No record of subsequent monumentation found in UNION COUNTY survey records.



Found SW BT, high stumped, 18" diameter, opened and found scribes



DESCRIPTION OF MONUMENT AND ACCESSORIES I ESTABLISHED TO PERPETUATE THE ORIGINAL LOCATION OF THIS CORNER:

At record bearing and distance from found BT, I set a $2\frac{1}{2}\times30$ " aluminum pipe with aluminum cap marked as shown below, 28" in the ground, from which:

NEW BEARING TREES AND OBJECT:

A 12" diameter White Fir bears N 57°E, a distance of 20.60 feet, marked "X"

A 6" diameter White Fir bears S 7°W, a distance of 57.35 feet, marked ¼ S28 BT.

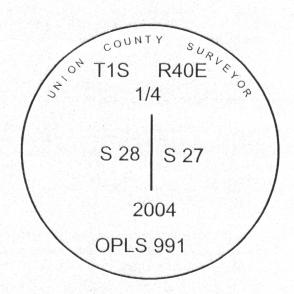
An 8" diameter Western Larch bears S 53°W, a distance of 51.15 feet, marked "X" BT"

A 5/8"x30" iron pin with 1 inch aluminum cap marked NW RP bears N 17°W, a distance of 16.45 feet,

I hereby certify that the corner was monumented on November 26, 2004. Witness: Greg Blackman, Jr.

REGISTERED **PROFESSIONAL** AND SURVEYOR 1. BE. OREGON **GREGORY T. BLACKMAN** 991

Renewal Date: December 31, 2005



UNION COUNTY **SURVEYOR** Date Received 12/31/04 2/8/04 Filed By R. ROBINSON DORRY File Number 001-2005 R

I used a steel tape and magnetic compass in the establishment of new bearing trees. The magnetic declination used was 18° East. The distance to the bearing tree is to a 50d spike driven on the right side of the tree at the root crown. I attached a brass washer marked OPLS 991 to the BT blaze. Distance to bearing object is to the center of the Aluminum cap.

RECOVERY NOTES BOISE CASCADE CORP. PROPERTY CORNER INVESTIGATION

LOCATION	T. 15 R. 40E Mer. State OR
	Forest Dist. Elgin
Sec.	Compartment or Tract M. than's
	LEGEND
中一	Corner searched-no evidence
	Corner or accessory found
	Corner marked by perm. mon.
DESCRIPTION OF FOUND CORNER	
	SIZE:
HEIGHT ABOVE GROUND:	CONDITION:
MARKINGS:	
One location tag and ST tag are present	
LOCATION TO TOUR DESCRIPTION OF FOUND ACCESSORIES	
A III III A A A I A IN CONSTITUTE	
A portion be I may marked BT is present	
A portion of the original of the poster of the present the 12 dia (murzis) 528W 92 project 50028 DT (SW quadrant). No sign of the seconds DT was murical	
I Guldwaland No sian of the second Di	
South the street of the street	
Area will be longed through in 1913, to high the Note: Indicate full investigative details on back of form and where cruise tay placed in reference to corner.	
PHOTO IDENTIFICATION	
Symbol & date 1982	Line or 19A Exposure
How Identified	Where filed
RECOVERED BY: D.M.	
DATE: 12 22 83	TITLE:

UNION COUNTY SURVEYOR

Date Received 1-4-88

Date Filed 1-7-88

BY G. LANGLITZ, DEPUT

File No. 24-88R

CERTIFIED RECORD OF LAND CORNER MONUMENTATION

HISTORY OF ORIGINAL CORNER ESTABLISHMENT:

Corner established by Henry Meldrum under GLO Contract number 450, dated June 11, 1882. Surveyor General record states: Set a post 3 ft. long for 4 corner, marked 4 sec. cor, From Which:

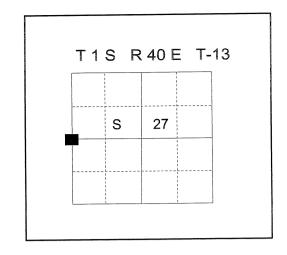
A fir 12 inches in diameter bears N43°E, 41 lks. Marked ¼ S BT.

A fir 12 inches in diameter bears S28°W, 15 lks, marked 4 S BT.

No record of subsequent monumentation found in UNION COUNTY survey records.

DESCRIPTION OF CORNER EVIDENCE FOUND:

Found SW BT, high stumped, 18" diameter, opened and found scribes



DESCRIPTION OF MONUMENT AND ACCESSORIES I ESTABLISHED TO PERPETUATE THE ORIGINAL LOCATION OF THIS CORNER:

At record bearing and distance from found BT, I set a $2\frac{1}{2}\times30$ " aluminum pipe with aluminum cap marked as shown below, 28" in the ground, from which:

NEW BEARING TREES AND OBJECT:

A 12" diameter White Fir bears N 57° E, a distance of 20.60 feet, marked "X"

A 6" diameter White Fir bears S 7°W, a distance of 57.35 feet, marked ¼ S28

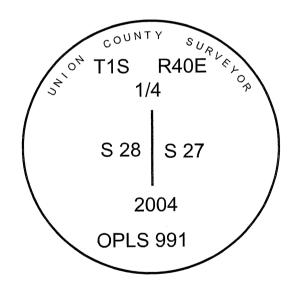
An 8" diameter Western Larch bears S 53°W, a distance of 51.15 feet, marked "X" BT"

A 5/8"x30" iron pin with 1 inch aluminum cap marked NW RP bears N 17°W, a distance of 16.45 feet,

I hereby certify that the corner was monumented on November 26, 2004. Witness: Greg Blackman, Jr.

REGISTERED **PROFESSIONAL** AND SURVEYOR BEU OREGON **GREGORY T. BLACKMAN** 991

Renewal Date: December 31, 2005



UNION COUNTY **SURVEYOR** File Number <u>001 - Z005</u> R

I used a steel tape and magnetic compass in the establishment of new bearing trees. The magnetic declination used was 18° East. distance to the bearing tree is to a 50d spike driven on the right side of the tree at the root crown. I attached a brass washer marked OPLS 991 to the BT blaze. Distance to bearing object is to the center of the Aluminum cap.

HORIZONTAL CONTROL DATA

UNION COUNTY, OREGON OREGON STATE PLANE, NORTH ZONE (3601)

STA NAME:

200501

1/4 SECTION CORNER COMMON TO SECTIONS: 27 and 28

TWP.

1 S. RGE. 40 Ē. GEODETIC COORD: NAD 83(91)

DATE TIED: December 2004

LAT:

45 ° 26 '

57.96341 " N

SURVEYOR: GREGORY T. BLACKMAN

LONG:

117 ° 48 '

31.72738 " W

OPLS 991

FIRM: BAGETT, GRIFFITH, & BLACKMAN

2006 ADAMS AVENUE

LAGRANDE, OR 97850

(541) 963-6092

SP. COOR: NAD 83(91)

N:

661452.191

INT FT.

E:

8892610.066

INT FT.

TYPE: GPS

THETA:

54 '

ORDER: SECOND CLASS: 1

SCALE FACTOR:

0.9999065628

30.9647447 "

ELEV:

4361.34

US FT.

ELEV: DATUM: NGVD 29

COMMENTS:

Corner is 2 ½" aluminum monument marked as shown:

T1S R40E S 27 S 28 2004 **OPLS 991**

REGISTERED **PROFESSIONAL** AND SURVEYOR

OREGON

GREGORY T. BLACKMAN 991

Renewal Date: December 31, 2005

1 METER = 3.2808333333... US FEET = 39.37 INCHES

1 METER = 3.280839895 INT'L FEET OR 1 INCH = 2.54 CM

TO CALCULATE ELEVATION FACTOR (IN THE NORTH AMERICAN CONTINENT)

DIVIDE 20,906,000 BY (20,906,000 + ELLIPSOID ELEV. IN FEET)